## Local Plan 2021-2041 Spatial Options Consultation results



## **Engagement Statistics**

Visitors to the websites during the Spatial Options Consultation

- Herefordshire Council 814
- Common Place 3624



Including the following:

Members of the public

Parish and Town Councils

**Neighbouring County Councils** 

Statutory Consultees such as Welsh Water; Environment Agency; Natural England; National Grid;

Woodland Trust; Wildlife Trust; CPRE; NFU

NHS Property Services; West Mercia Police; Coal Authority; Mineral Products Association

Businesses, Developers and Consultants

954 comments

25 Settlement/site land submissions





## Option preferences

### Strategic Spatial Options Results



#### Option 3: (39%) Focus Growth across market towns and Hereford

Option 1: (23%) Housing Need Baseline

Option 2: (15%) Focus on Market Towns and Rural Based Growth

Option 5: (11%) New Rural Settlement With Growth Focused in Leominster and Bromyard

Option 4c: (5%) Ledbury as a Growth Town

Option 4a: (5%) Leominster as a Growth Town

Option 4b: (2%) Ross-on-Wye as a Growth Town

## Option preferences

#### **Rural Options Results**



Rural Areas Option 4: (30%) Focus growth within settlements outside AONBs and conservation areas.

Rural Areas Option 2: (25%) Focus on larger settlements.

Rural Areas Option 1: (23%) Current Strategy. Dispersed approach across settlements.

Rural Areas Option 3: (22%) Focus growth on rural hubs.



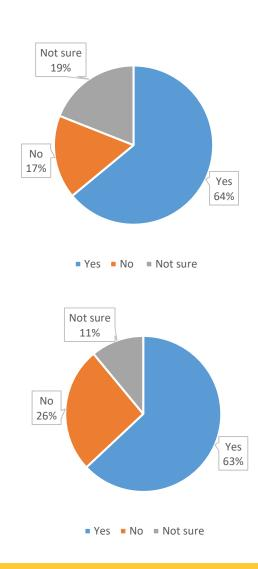
## Vision and Objective results

#### **Vision**

Q1 - Do you agree with the vision and does it reflect your priorities for the county?

#### **Objectives**

Q2 - Do you agree with the objectives and do they reflect your priorities for the county?



## Some recurring themes

#### Travel/Transport/Movement



- Investment in infrastructure and transport links
- Support increased use of electric vehicles
- Consideration of the disabled and elderly in safety of routes and methods of transport
- Practicalities of Active Travel in urban and rural settings
- Potential for new development linked to railway stations/lines

## Some recurring themes



#### Climate Change and sustainability

- Relationship between protection of habitats for wildlife; natural infrastructure and Climate Change
- Improved drainage and flood defences
- Renewable energy and sustainable heating methods for new development
- Enabling communities to cope with effects of Climate Change
- Importance of sustainable farming practises and protection of soil

## Some recurring themes

#### **Housing and Design**

- Emphasis on good quality, sustainable affordable housing
- Opportunity to address all aspects of environmental issues
- Recognition of new technologies and changed working lifestyle practices
- Right house, right place
- Second homes and making housing unaffordable
- Need for key services where there is development

# Local Plan 2021-2041 Policy Options Consultation – 4 April to 16 May 2022



#### **Policy Options**

- Introduction to Policy Options Consultation
- Currently underway until 16<sup>th</sup> May
- Place based consultation to take place Summer 2022
- Policy themes
- Q & A



#### Climate change

- Climate Change Act target: UK to achieve net zero greenhouse gas emissions by 2050.
- > 2019 Herefordshire Council Climate & Ecological Emergency target: carbon neutral by 2030



Fact: average household consumption emissions in **Herefordshire**: **17.8 tonnes CO<sub>2</sub>e** per year, compared to **national average of 13.1 tonnes** 

- National guidance: plans should take a proactive approach to mitigating & adapting to climate change – top priority for planning
- Significant areas of Herefordshire are lowlying and liable to flooding
- Herefordshire is a rural county challenge to reduce CO<sub>2</sub>





 How can we ensure that the mitigation of and adaptation to climate change are fully addressed?

Would this be best through:

- a single detailed policy on climate change; or
- wording embedded throughout all policies;
- or a combination of both?



#### **Natural and Historic Environment**

- Environment Act 2021 seeks Biodiversity Net Gain and Local Nature Recovery Strategies to address degradation of habitats and species.
- Green/Blue Infrastructure evidence out of date and requires updating.
- National guidance: States that plans should recognise the intrinsic character and beauty of the countryside, and that strategic policies should provide for the conservation and enhancement of landscapes which includes townscapes.
- National guidance: States that local Plans should set out a positive strategy for the conservation and enjoyment of the historic environment.





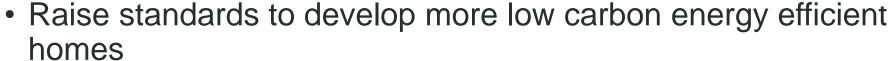
- Options for a separate townscape policy as well as a dark sky policy?
- Maximise biodiversity net gain from 10% baseline? Close the gap between the strategic and local biodiversity policies with the use of Design Codes? Consider a separate policy for Biodiversity Net Gain?
- Current green infrastructure needs updating in line with current guidance. Should the policy be strengthened to ensure it applies to all types and scale of development?
- Is the current policy framework for the historic environment broadly effective?



#### Design

Local/National Guidance on design policy making:

- Have greater emphasis on design and community involvement.
- Build well designed places that are sustainable and of a better quality, greater emphasis on National Model Design Code and Guide



 Include design codes in the local framework, with community involvement in local Design Codes.



- How do we create better and well designed places in Herefordshire?
   More detailed policies in the Local Plan? More place based policies or county level/local design guidance?
- How should we include local communities in design policy/guidance?
   Should Parish Councils continue to develop local policy through NDPs?
- How should design policies proactively deal with the climate emergency?
   Promote low carbon/zero carbon developments in additional policy?



#### **Transport**

- National Level: Decarbonising Transport Strategy for Britain
- Levelling Up White Paper and Active Travel England
- Herefordshire: Climate emergency declaration, Hereford Masterplan
- Emerging Evidence Base: Transport Scoping Report



- Should more emphasis be on the climate emergency in transport policy, such as a requirement of electric car charging points for new developments?
- Should the rural nature of the county be further addressed, for example through rural cycle highways?
- Could transport policy be further integrated to design policies, in line with the new national design code?



## Q & A session

- Climate Change
- Historic and Natural Environment
- Design
- Transport



#### **Access to Housing**

- Housing affordability a big issue in Herefordshire- particularly in rural areas.
   Poorer affordability ratio compared with the West Midlands region as a whole.
- Attaining affordable housing and range/mix difficult on smaller housing schemes.
- Assessment of the accommodation needs of Gypsies and Travellers is underway. Local Plan will need to address these needs through site allocations.
- Government is keen to promote different means of housing delivery to boost supply, encourages councils to increase the provision of self build plots in their areas.

- What types of specialist housing are required to respond to the needs of the local population?
- How can we better address the need for affordable housing in rural areas?
- How can we identify good sites for the travelling community?
- How can housing policies proactively promote alternative means of affordable housing delivery? e.g. Self build, community led housing projects?

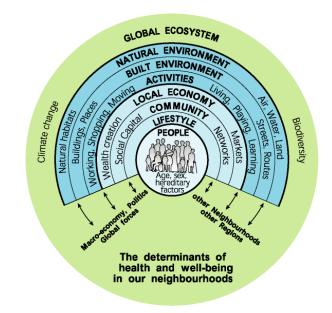


#### Community, open space and health

 Local Plan must ensure that Herefordshire's Communities have good access to community and health services.

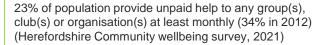
 New developments should be designed in a way to enable healthy and active lifestyles for all.

 Maintaining good quality open space for range of sport and recreational purposes, as well as extending green and blue infrastructure networks, will be key requirement. The health map: Barton and Grant 2006 developed from a concept by Whitehead and Dahlgren 1991









8% of people surveyed said that parks and open spaces needed improving (4th highest concern) (Herefordshire Community wellbeing survey, 2021)



Physical activity rates within Herefordshire are similar to England, although over 20% are considered to be physically inactive. (Understanding Herefordshire, 2017/18)



- How can we ensure that land use planning promotes good health and well-being in the county?
- How can we ensure that existing social and community facilities in the county are retained? Place based approach needed?
- How can open space incorporate opportunities to allow biodiversity to thrive and for rewilding?
- How do we ensure that health issues are embedded throughout the plan?
- How can open space accommodate more community growing and other local sustainable food production practices to support community cohesion?

#### **Rural Areas**

 Definition of "exceptional quality design" where dwellings in open countryside are proposed.

 Inclusion of reference to potential for self build dwellings, possible size limits on isolated dwellings, and exploring opportunities for carbon reduction.

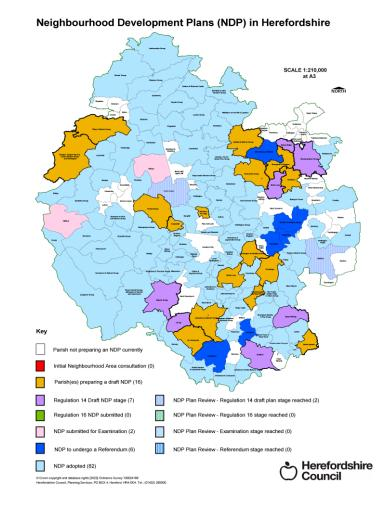
 Consideration of the approach to the re-use of rural buildings – can they be limited to sustainable locations and be demonstrably redundant.

 Rural economy policy- should agricultural and food production development the countryside be addressed.

- Should new rural area policies go beyond updating to reflect changes to national guidance?
- Should rules for developments in the open countryside take a local based approach?
- Should policies regarding size limits be for isolated housing in the countryside be introduced?
- Should there be policies regarding adaptable living opportunities within the open countryside?
- Should there be a policy specifically for seasonal workers accommodation?

#### The role of Neighbourhood Planning

- Herefordshire has taken a positive approach to Neighbourhood Planning since their introduction in The Localism Act 2011, with a high take up rate.
- These must conform with the county wide policies in the Local Plan
- After 10 years in practice, it is appropriate to review their role, and how they may align with the next Local Plan 2021-2041.



- Should we continue with the current approach?
- To revert the site allocations and settlement boundary delineation back to the Local Planning Authority?
- Town and Parish councils could prepare design codes for their local area rather than a Neighbourhood Development Plan?



## Q & A session

- Housing
- Community, open space and health
- Rural areas
- The role of Neighbourhood Planning



#### **Employment**

- Herefordshire currently has lowest economic output in England- 19% below national average.
- Low unemployment- but also low wages.
- Under delivery of strategic employment sites.
- Employment Land Requirements Study Underway.
- Existing sites harder to protect with changes to UCO.
- Transition to low carbon economy- attracting creative and green tech industries.



- Should the Local Plan seek to designate protect existing areas in employment use?
- Should this chapter of the Local Plan include a policy to enable home working and home based businesses?



#### **Town Centres**

- Decline of physical retail use, impact of Covid-19 Pandemic
- Internet sales as percentage of total retail sales has increased from 19% to 29% from 2019-2021.
- Changes to Use Class Order classification
- Emerging evidence base- Town Centre and Retail Assessment









 Town centre and retail- is the use of the term primary shopping areas still relevant?

 Could an additional policy be drafted in regards to the use of upper floors within town centres?



#### **Tourism**

- Tourism an important contributor to the economy of Herefordshire.
- Increasing demand for less traditional forms of rural accommodation e.g. glamping.
- Tension between locating sustainably and recognising attraction of the rural areas.
- Definition of "Sustainable Tourism"?







- Should the Local Plan seek to define "sustainable locations" in which rural visitor accommodation can be permitted?
- Should the Local Plan provide specific policy guidance on tourist accommodation, such as glamping sites?
- Are there other aspects to tourism in the county that should be considered in planning policy?



## Q & A session

- Employment
- Town Centres
- Tourism

