

Leica DISTO[™] D5 Measure distances and much more



205 Westwood Ave Long Branch, NJ 07740

1-877-742-TEST (8378)



DISTO= DS

CLEAR



Leica DISTO™



Can it reach that far?

The Leica DISTO[™] D5 is designed with many functions and features to make measuring easier, particularly when you are working outdoors.

- Its large, high resolution colour display presents the measurement results and additional information in an easy to read format.
- A host of functions help you quickly and precisely to resolve almost any measurement situation.

A robust housing gives optimum protection against splash water and dust.





Digital Pointfinder

The integrated digital Pointfinder with a 4x zoom and 2.4" colour display makes finding the target at long distances much easier. Its high resolution capability provides a sharp, crystal-clear image, which allows measurements to be taken even in glaring sunshine.



Tilt sensor

Thanks to the in-built tilt sensor, you can quickly and simply measure tilts up to \pm 45°. The tilt sensor also allows you to measure absolutely horizontally or measure past obstructions (horizontal distance).

Power Range Technology™

The integrated Power Range Technology™ allows you to measure long distances very simply. Measure up to 100 m without a target plate, and even up to 200 m using a target plate, without having to take a single step.

7.680m

54.629m²

17.114^{m²}

Spot-on measurement

The laser makes it possible! The laser dot is clearly visible, therefore you always know exactly where you are measuring, which is especially useful in difficult to access places. So you can take absolutely precise measurements, even over long distances.

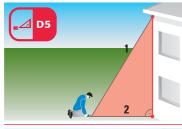
Details displayed

Additional information about the measurements, e.g. room dimensions or angles, is available at the touch of a button.

Leica DISTO[™] D5 The perfect way to achieve your measurement goals

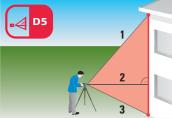


Indirect Pythagorean measurement



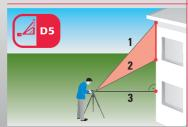
Single Pythagorean measurement

Just two measurements are enough to indirectly calculate the horizontal or vertical distances. It is important to ensure the 2nd measurement is at right angles to the target object – easy with minimum measurements.



Double Pythagorean measurement

Using a tripod you can measure horizontal and vertical distances. The Leica DISTO[™] determines the results for you out of three measurements. Functions such as minimum and maximum measurement help you find the correct measuring point.



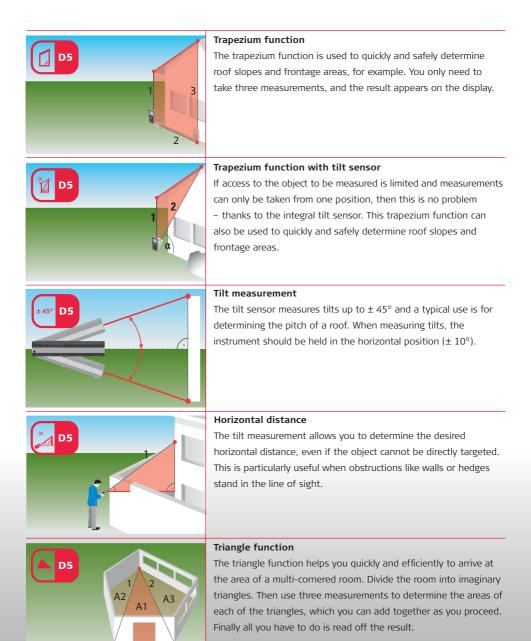
Double Pythagorean measurement (chain values)

With just three measurements, you can also determine partial heights, e.g. balcony or window heights. This is, of course, possible horizontally and vertically.

Special functions

3

A = A1 + A2 + A3



Delivery package and accessories



Leica DISTO™ D5 delivery package

DISTO[™] accessory range



Softbag Art. No. 667169



Arm holster Art. No. 739200 For Pocket PCs



Laser glasses Art. No. 723777 For better visibility of the laser dot outside.



GLK 25 charger with rechargeable batteries, EU version, Art. No. 741905

4 rechargeable batteries Art. No. 741897



Stick-on target plates Art. No. 723774 (45 mm x 100 mm) For fixing on edges



Stick-on target plates Art. No. 766560 (197 mm x 274 mm) For placing on ground markers



Target plate Art. No. 723385 DIN A4 with two different surface



Tripod Leica TRI 100 Art. No. 757938 Quality tripod with very easy fine adjustment.



Laser class II in accordance with FDA 21CFR Ch.1 § 1040

Laser class 2 in accordance with IEC 60825-1 and EN 60825-1 All illustrations, descriptions and technical specifications are subject to change without prior notice. Printed in Switzerland. Copyright Leica Geosystems AG, Heerbrugg, Switzerland, 2008

Functions	D5
Minimum / maximum measurements	\checkmark
Continuous measurement	\checkmark
Addition / subtraction	\checkmark
Area / volume measurements	\checkmark
Room dimensions	\checkmark
Indirect measurement with Pythagoras	\checkmark
Horizontal distance past obstructions	\checkmark
Trapezium measurements	\checkmark
Technical Data	
Typical measuring accuracy	± 1.0 mm
Range	0,05 to 200 m
Power Range Technology™	\checkmark
Distance in m Ø laser-spot in mm	10, 50, 100 m 6, 30, 60 mm
Tilt sensor Measurement range Accuracy to laser beam Accuracy to housing	± 45° ± 0,3° ± 0,3°
Units in tilt sensor	0,0°, 0,00%, mm/m, in/ft
4-fold digital viewfinder	\checkmark
Store constant value	1
Recall last values	20
Time delay release (timer)	\checkmark
Display illumination	\checkmark
Measuring units	0,0000m, 0,000 m, 0,00 m, 0,00 ft, 0' 00" 1/32, 0,00 in, 0 1/32 in, 0,000 yd
Measurements per battery set	up to 5.000
Multifunctional end piece with automatic detection	\checkmark
Metal tripod mounting thread	\checkmark
Batteries	Typ AA 2x1,5V
Spray proof / dust protected IP54	\checkmark
Dimensions	143,5x55x30 mm
Weight with batteries	195g



Detlef Foht (Crane Driver)

"I often have to measure long distances on site. Therefore I find the Leica DISTO™ D5 with its digital Pointfinder extremely useful." Wilfried Fink (Joiner) "An instrument that measures distances and tilts, is robust and still fits into my pocket. Pure genius!"

Dealer Stamp







- when it has to be **right**