706 Bloomfield Ave, Montclair NJ

Prime restaurant location in downtown Montclair



Turn-key 2nd Gen Restaurant Space – Across from Whole Foods

1,200 SF

David Townes

Managing Director +1 917 993 5515 david.townes@jll.com

Alana Friedman

Vice President +1 201 741 0990 alana.friedman@jll.com



Property Location

- » Prime storefront on Essex County's main Thoroughfare
- » Desirable downtown Montclair, with access to easy parking

Retail Availability

- » 1,200 SF
- » Presently Hamburguesa restaurant
- » Across from Whole Foods, and next to Toast, Uncle Momo & Jack's Lobster
- » Possession: To be arranged

Pricing Guidance

» \$55.00 PSF Base Rent + \$12.00 NNN

Trade Area Co-Tenants



UNCLE MOMO









Site Plan



Bloomfield Avenue



Explore the Community

Montclair Map

MONTCLAIR ART MUSEUM CULTURE AND COMMUNITY

Over 100 years old and boasting over 12,000 items on display, Montclair Art Museum is a center of multiple disciplines of art, with a particular focus on American and Native American art forms. The first Friday of the month extends free admission, encouraging new patrons to join in on all the museum has to offer. More than 70,000 people visit the museum per year, and with all that the museum has on display, it's easy to see why!











Orange Road






WHOLE FOODS

Whole Foods offers its shoppers the highest quality and premier selection of fresh, and prepared foods. Located on Bloomfield Avenue, Montclair's Whole Foods has been a part of the community for 20 years, and continues to be the hub of organic (and conventional) groceries to residents.



Valley Road

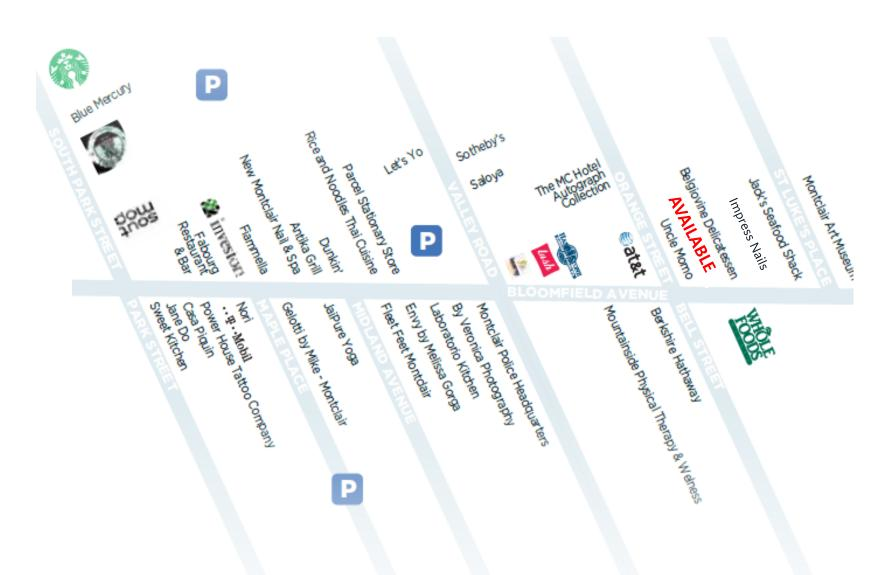


VALLEY & BLOOM

Newly opened, this mixed-use complex is part of the Montclair Gateway Redevelopment Plan. Phase I of the plan, which includes the residential portion, features 258 rental units Phase II is currently under construction, and involves the development oif the MC Hotel, a branch of the Marriott International's Autograph Collection. In total, Valley & Bloom's two, sixstory buildings offer 258 rental units, 20,000 square feet of office space, 22,000 square feet of retail space and 571 parking spaces.



Retail Map



Retail Aerial



Demographics



1 Mile

2 Mile

3 Mile

20,917

79,789

179,636

Population



1 Mile

2 Mile

3 Mile

\$117,328

\$122,148 \$102,977

Med. HH Income



1 Mile

2 Mile

3 Mile

13,258

29,743

54,955

Employees



1 Mile

2 Mile

3 Mile

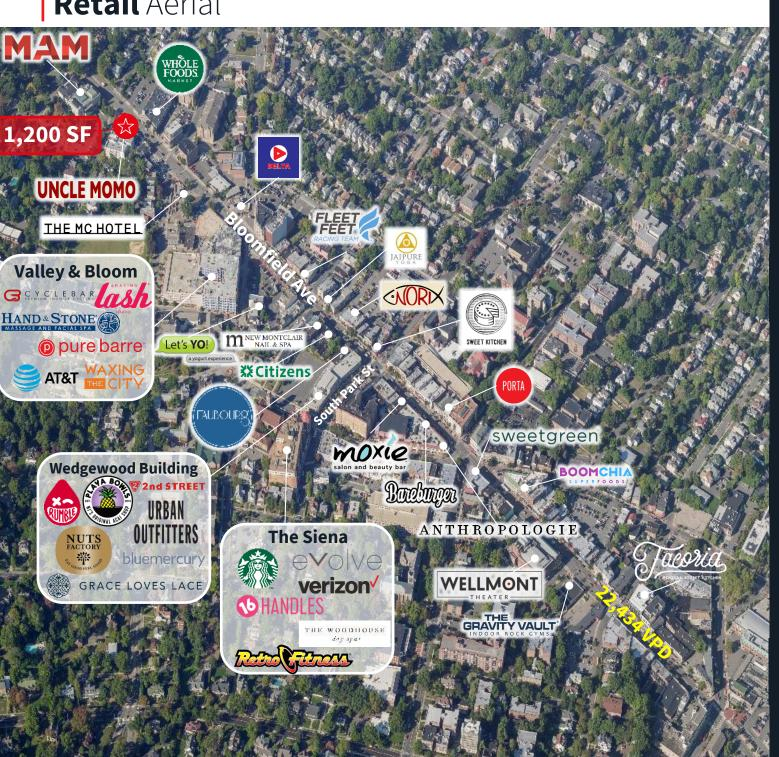
2,173

5,005

8,286

Businesses

Demographics Source: CoStar 2024



2nd Generation **Restaurant**



For more information contact:

David Townes

Managing Director +1 917 993 5515 david.townes@jll.com

Alana Friedman

Vice President +1 201 741 0990 alana.friedman@jll.com