Visiting Lake Charles/Southwest Louisiana provides a great opportunity for families to unwind and relax along one of the area's Gulf Coast waterways and beaches to do a little crabbing, freshwater or saltwater fishing. So, get that crabbing line and your rod and reel, or cane pole if you'd prefer. Come relax, and let the

only thing "online" be the fish or crab at the end of your line.

Catch Your Limit

Southwest Louisiana is known for the size and quantity of redfish, speckled trout and flounder caught in inland saltwater or brackish areas. If you catch all three species in one day, it's known as a Cajun Grand Slam. Calcasieu Lake is heralded as a trophy speckled trout

paradise. Further north without the influence of the Gulf and where the water loses the salt, bass, crappie and catfish are what you'll find.

Cast a Wide Net


Using a cast net can also put seafood on your table. With a few tips on tossing, you may produce a few pounds of white or brown shrimp. Take note that onshore

shrimpers need a basic and saltwater permit to catch these shrimp. To catch fresh blue crab, some string, a dip net and



meat (the locals prefer chicken necks) are all you're gonna need. Hot spots to partake in these outdoor activities include: Calcasieu Lake, Hackberry, Sabine and Rockefeller Wildlife

Refuges, Individuals





crabbing for
recreational
purposes are not required to
possess a basic recreational
fishing license unless on
state wildlife refuges, such as

Rockefeller, where a license or Wild Louisiana stamp is required.

Best Times To Fish


Southwest Louisiana's subtropical climate leads to great fishing year-round. Peak times for speckled trout and redfish are March through October. Calcasieu Lake usually comes to its peak in the fall season, as flounder run, schools of redfish are on the prowl, and specks feed to survive the winter. Whether it's freshwater, saltwater, or that Cajun Grand Slam, fishermen find a good catch, and catch a good time!



For information on local guides, log onto **VisitLakeCharles.org/hunt-fish**.

BE SAFE BE LEGAL

Permits are available at many sporting goods stores in the area, or by contacting the Department of Wildlife and Fisheries at 888-765-2602 or online at wlf.louisiana.gov. This website notes all current limits and regulations.




For more information about the outdoor experiences to be had along the Creole Nature Trail All-American Road—such as birding, fishing, crabbing and wildlife viewing—visit CreoleNatureTrail.org.

Go to iTunes App Store or Android Market and search "Creole" to download the FREE Creole Nature Trail app for your smartphone or tablet



337.436.9588 · 800.456.7952

For complete information on Southwest Louisiana, stop by the Lake Charles/Southwest Louisiana Convention & Visitors Bureau's tourist information center located at 1205 N. Lakeshore Drive in Lake Charles or visit VisitLakeCharles.org.





PARISH BOAT LAUNCHES

1 Alligator Park N 30.3631 W 93.7221 Old River Slough, tributary of Sabine River

Bass Lake Boat Launch Bass Lake

3 Holbrook Park N 30.348541 W 93.295521 West fork of the Calcasieu River

4 Anthony Ferry Road N 30.2914 W 93.3156 Houston River to Calcasieu River Freshwater

Sam Houston Jones State Park N 30.294713 W 93.265594 West fork of the Calcasieu River

West Fork Boat Launch [North Westlake] N 30.299150 W 93.250242 Calcasieu River Freshwater

Parkside Marina Calcasieu River

8 Moss Bluff Theriot Road English Bayou Boat Launch N 30.298955 W 93.188257 English Bayou, Calcasieu River

9 White Oak Park Calcasieu River

1-10 Bridge Boat Launch N 30.237463 W 93.238985 Calcasieu River & Lake Charles

West Fork Boat Launch [South Westlake] N 30.252616 W 93.246804 Calcasieu River

Riverside Park N 30.252890 W 93.245035 Calcasieu River

🔞 Saltwater Barrier **Boat Launch** N 30.254314 W 93.218030

Lake Calcasieu 14 Mac Cobbs Boat Launch N 30.265590 W 93.197649

Moss Bluff Bay,

Calcasieu River Freshwater 6 Goodman Road

Boat Launch N 30.262329 W 93.155072 English Bavou

17 LaFleur Park [I-210] Prien Lake

18 Prien Lake Park N 30.190297 W 93.267383 Prien Lake

(19) Vinton Canal Boat Launch Vinton Canal

20 Hwy. 108 Boat Launch Choupique Bayou

210ld Highway 90/ Burnout Bridge N 30.102061 W 93.693135 Sabine River tributary Brackish

North Choupique Bayou Boat Launch N 30.097291 W 93.360387

Calcasieu Point Landing N 30.104217 W 93.306767 ndustrial and Intracoastal canals adiacent to Turner's Bay and Calcasieu Lake

24 Nelson Road Boat Launch N 30.097693 W 93.248854 Black Bayou

25 Rossignol Boat Launch Bell City Drain Ditch

26 Lorrain Park N 30.129731 W 92.907625 Lacassine Bayou Freshwater

27 Ellis Moss Road Kavak Launch N 30.053007 W 93.240575 Choupique Bayou

28 Intracoastal Park/ Ellender Bridge Intracoastal Waterway/

29 North Fork Black Bayou N 30.078230 W 93.286547 Black Bayou

> CAMERON **PARISH BOAT**

30 Davis Seafood Launch N 30.005813 W 93.334383 Calcasieu Ship Channel/ Lake Calcasieu

31 Spicer Hughes Marina Kelso Bayou and Lake

32) South Fork Black Bayou Black Bayou, access to Intracoastal Waterway

33 Lacassine National 16,000 acre impoundment

34 Sabine Wildlife Refuge/ N 29.920914 W 93.381439 Western interior of Sabine National Wildlife Refuge

35 Hackberry Boat Launch N 29.987810 W 93.337843 Calcasieu Ship Channel/ Lake Calcasieu

36 Dugas Landing N 29.966919 W 93.342184 Calcasieu Ship Channel/ Lake Calcasieu

37 Hebert's Marina Lake Calcasieu

38 Sabine Wildlife Refuge/Hog 50 Davis Road/ N 29.909078 W 93.382586 Lake Calcasieu

Sabine Wildlife Refuge/ Hog Island Gully West N 29 909533 W 93 383308 Eastern interior of Sabine National Wildlife Refuge

Cameron Prairie Refuge/ WestBank Fishing Road N 29.945667 W 93.084972 Canals of Cameron Prairie

N 29.934306 W 93.078972 Intracoastal Waterway Freshwater

(41) Conway LeBleu/

access to Outfall Canal Sabine Wildlife Refuge/ Big Cross Marais

Access to Gulf Sabine Wildlife Refuge/

West Cove [North]

N 29.866483 W 93.452686 Lake Calcasieu A Sabine Wildlife Refuge West Cove [South] N 29.866590 W 93.453929

National Wildlife Refuge Sabine Wildlife Refuge Blue Crab

[Non-motorized hand-launch only N 29.878922 W 93.425564 Units 1A and 1B of Sabine National Wildlife Refuge

Sabine Pass Boat Launch [LA] N 29.767894 W 93.892542 Sabine Lake Saltwater

Deep Bayou Fork
Kayak Launch N 29.774212 W 93.734665 Sabine River, Sabine Lake

Deep Bayou Landing N 29.790530 W 93.750140 Sabine River, Sabine Lake Freshwater

West Ferry Landing N 29.80461 W 93.34913 Calcasieu Ship Channel, access to Gulf and Lake Calcasieu Saltwater

Jetty Boat Launch N 29.767917 W 93.342203 Calcasieu Ship Channel, access to Gulf

61) Grand Chenier Park Mermentau River

2 Joseph Harbor Launch Humbel Canal, access to Gulf